# unity connect Doncaster // DN8 5GS

A DEVELOPMENT BY



# **45 hectares (110 acres)**

Industrial, Logistics and Commercial Park

Individual buildings from 2,500 sq metres (25,000 sq ft) to 85,000 sq metres (850,000 sq ft)

JUNCTION 5, M18



Unity is a new award-winning development covering an area of 250 hectares (618 acres) in Doncaster, South Yorkshire. Unity is one of the largest regeneration and infrastructure projects of its kind in the UK and will deliver a mixed-use development of regional importance.

Unity will provide over 3,000 new homes in a broad range of settings and styles, a new town centre, offline marina, school and transport hub. There are over 60 hectares (150 acres) dedicated to a variety of new commercial uses.



Unity Connect is a new logistics, manufacturing and industrial development situated in a prime strategic location directly off Junction 5 of the M18/M180 motorway interchange.

Connect provides excellent access to the east coast ports at Immingham, Hull and Grimsby and is within close proximity to Doncaster Sheffield Airport.

Connect will be accessed directly from the new link road 'Unity Gate' which provides a new 2.9 kilometre (1.8 mile) route from junction 5 of the M18 motorway (where the M180 joins the M18) to Hatfield, Dunscroft and Stainforth, thereby improving access to the nearby railway station and the motorway network.



APPROXIMATELY 45 HECTARES (110 ACRES)



EXCELLENT MOTORWAY ACCESS



INDUSTRIAL, LOGISTICS AND MANUFACTURING USES



UP TO C.190,000 SQ M (2 MILLION SQ FT) CONSENTED

# Availability Units are available on both a pre let and freehold "build to suit" basis

UNIT	INDUSTRIAL	
INDICATIVE SITE LAYOUT ONE		
в	23,226 SQ M (250,000 SQ FT)	
C1	23,226 SQ M (250,000 SQ FT)	
C2	9,290 SQ M (100,000 SQ FT)	
D1	3,252 SQ M (35,000 SQ FT)	
F	5,574 SQ M (60,000 SQ FT)	

The indicative layouts demonstrate how the above unit sizes could be provided but occupier's specific requirements can also be accommodated. For larger enquires, including units up to 85,000 sq m (850,000 sq ft), please contact the Agents for more information.

UNIT	INDUSTRIAL	
INDICATIVE SITE LAYOUT TWO		
В	23,226 SQ M (250,000 SQ FT)	
C1	9,290 SQ M (100,000 SQ FT)	
C2	2,323 SQ M (25,000 SQ FT)	
C3	2,323 SQ M (25,000 SQ FT)	
C4	2,973 SQ M (32,000 SQ FT)	
C5	4,645 SQ M (50,000 SQ FT)	
C6	3,252 SQ M (35,000 SQ FT)	
D1	929 SQ M (10,000 SQ FT)	
D2	929 SQ M (10,000 SQ FT)	
D3	929 SQ M (10,000 SQ FT)	
F	5,574 SQ M (60,000 SQ FT)	

# Unity at a glance



250 HECTARES (618 ACRES)

OVER 3,000 NEW HOMES



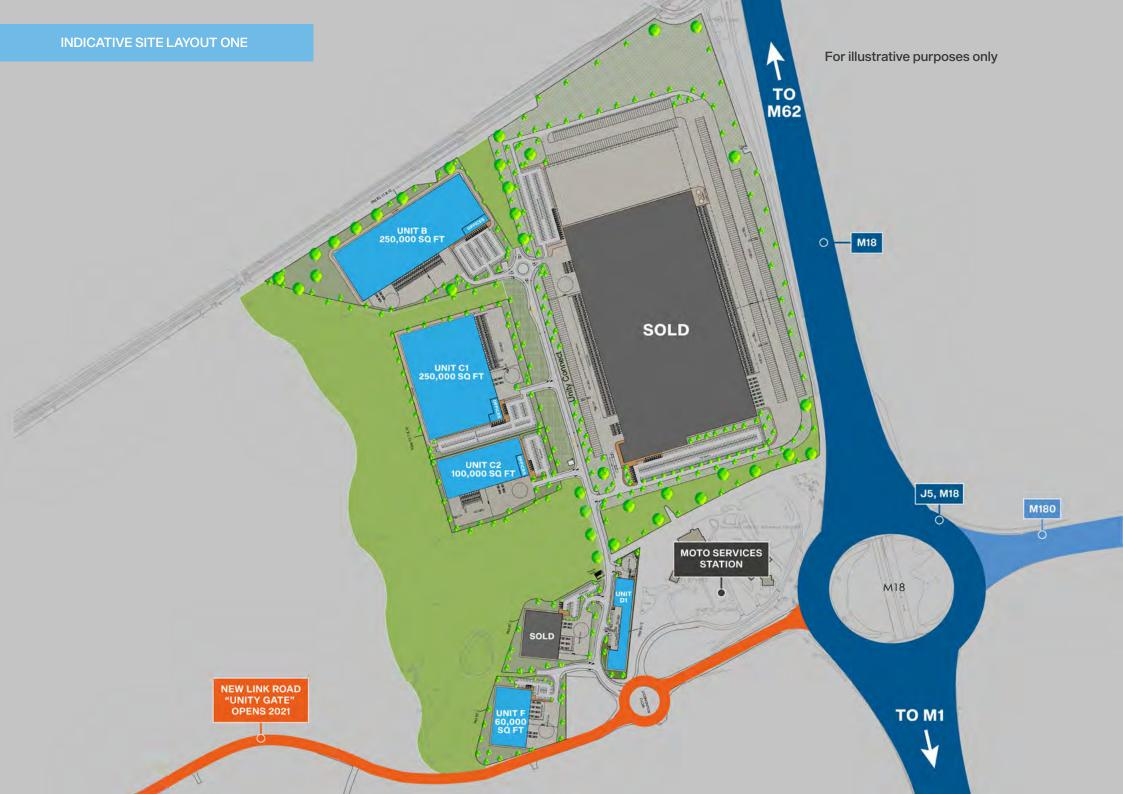




NEW TOWN CENTRE

NEW NEW OFFLINE TRANSPORT MARINA HUB





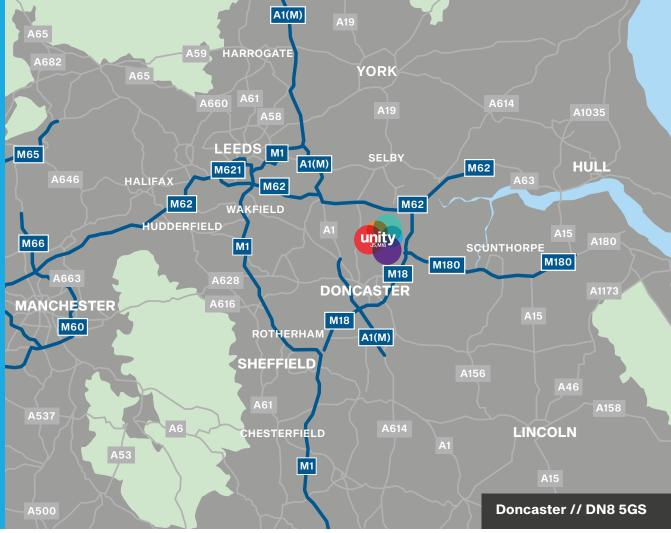


#### Location

Unity is situated in a prime strategic location on the eastern section of the M18/M180 motorway corridor, providing excellent access to the east coast ports at Immingham, Hull and Grimsby and is in close proximity to Doncaster Sheffield Airport.

22 miles from Sheffield, 43 miles from York, 33 miles from Leeds, 61 miles from Manchester and 170 miles from London. The site has direct rail links to a number of destinations such as Sheffield, Scunthorpe, Grimsby, Rotherham and the Meadowhall shopping Cente via Hatfield & Stainforth railway station.

A new link road currently under construction will provide direct access to/from junction 5 of the M18 as well as Hatfield and Stainforth railway station which provides regular services and a 15 minute journey time to Doncaster East Coast mainline station.



Travel

Hatfield and Stainforth





#### **Travel Times**

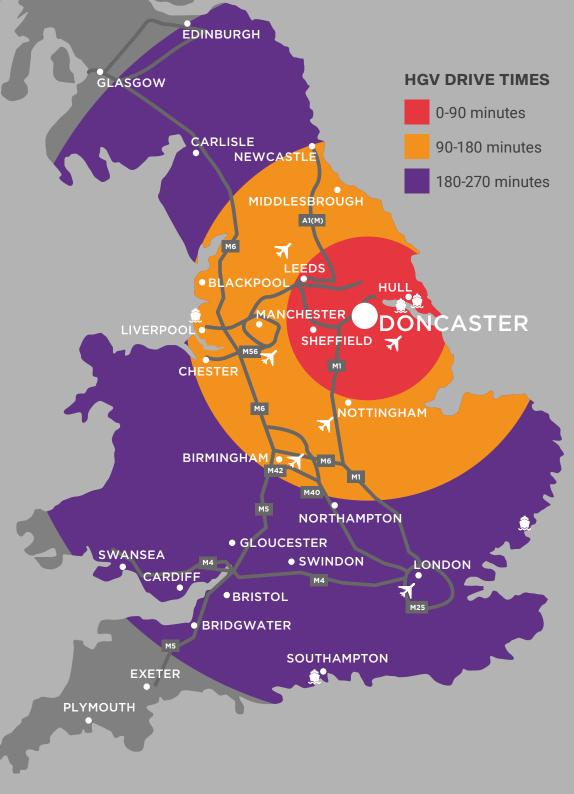


Doncaster	16 mins
Sheffield	35 mins
Leeds	45 mins
Nottingham	1 hour
Birmingham	1 hour 40 mins
Liverpool	1 hour 50 mins
London	3 hours 20 mins

Doncaster Sheffield	18 mins
Leeds Bradford	1 hour
East Midlands	1 hour
Manchester	1 hour 25 mins
Birmingham	1 hour 30 mins
London Heathrow	3 hours



Immingham	40 mins
Hull	45 mins
Liverpool	1 hour 40 mins
Felixstowe	3 hours 20 mins
Southampton	4 hours



### **Demographics**



**581 MANUFACTURING** BUSINESSES



**1,388 CONSTRUCTION** BUSINESSES



**1,172 WHOLESALE AND RETAIL BUSINESSES** 



**819 TRANSPORTATION AND** 



**1,586 BPFS AND TECHNICAL BUSINESSES** 



1,221 ADMIN, INFORMATION AND COMMUNICATION SUPPORT SERVICE



**DONCASTER'S GROWING POPULATION CURRENTLY** STANDS AT 310,500 -LARGER THAN SEVERAL **CITIES INCLUDING NEWCASTLE, DERBY AND** SOUTHAMPTON



THE LARGEST METROPOLITAN **BOROUGH COVERING** 220 SQUARE MILES OF **OPPORTUNITY** 



DONCASTER'S ECONOMY **CURRENTLY SUPPORTS** 8,800 BUSINESSES, 122,500 JOBS



**RECORD LEVELS OF INWARD INVESTMENT IN THE LAST 3 YEARS -**£460M AND 4,000 **JOBS CREATED** 





THE MEDIAN GROSS WEEKLY WAGE IS £479



**ACCESS TO 11.6 MILLION PEOPLE WITHIN A 30 MILE RADIUS** 



LABOR FORCE OF 187,400



**UNEMPLOYMENT RATE** 4.86%

#### Top jobs by location







#### Contact

Knight

🔷 Frank 0114 272 9750

0113 246 1533

020 7629 8171

KnightFrank.co.uk

For further information, please contact our agents:

**REBECCA SCHOFIELD** rebecca.schofield@knightfrank.co.uk

**IAIN MCPHAIL** iain.mcphail@knightfrank.co.uk

**CHARLES BINKS** charles.binks@knightfrank.com



**TOBY VERNON** toby@cppartners.co.uk

**ED NORRIS** ed@cppartners.co.uk

#### **Partners**





#### **Developer**

Unity is a 50:50 joint venture partnership between Waystone and Hargreaves Land.



MPORTANT NOTICE: Knight Frank and CPP give notice to anyone who may read these particulars as follows: 1. These particulars are prepared for the guidance only of prospective purchasers. They are intended to give a fair overall description of the property but are not intended to constitute part of an offer or contract. 2. Any information contained herein (whether in the text, plans or photographs) is given in good faith but should not be relied upon as being a statement or representation of fact. 3. Nothing in these particulars shall be deemed to be a statement that the property is in good condition or otherwise nor that any services or facilities are in good working order. 4. The photographs appearing in this brochure show only parts and aspects of the property at the time when the photographs were taken. Certain aspects may have changed since the photographs and it should not be assumed that the property remains precisely as displayed in the photographs. Furthermore no assumptions should be made in respect of parts of the property which are not shown in the photographs. 5. Any areas, measurements or distances referred to herein are approximate only. 6. Where there is reference in these particulars to the fact that alterations have been carried out or that a particular use is made of any part of the property this is not intended to be a statement that any necessary planning, building regulations or other consents have been obtained and these matters must be verified by any intending purchaser. 7. Descriptions of a property are inevitably subjective and the descriptions contained herein are used in good faith as an opinion and not by way of statement of fact. Photgraphy taken Novemeber 2019. Published July 2020.

